



Highlights from MCAP's Fall 2017 Data Release: GGH Residential Land Value Market Report

Presentation by:

Matthew Taylor U E
Researcher
Centre for Urban Research and Land Development (CUR), Ryerson University

To:

CUR Seminar:

What is Happening in Markets for Residential Land in the Greater Golden Horseshoe? Thursday, December 7th, 2017

MCAP's Methodology



Residual Land Value Analysis

- Sales Price (Costs + Profit) = Land Value
- Servicing, Development Costs, Construction Costs, etc.

Single Detached and Townhouse Lot Value Estimates:

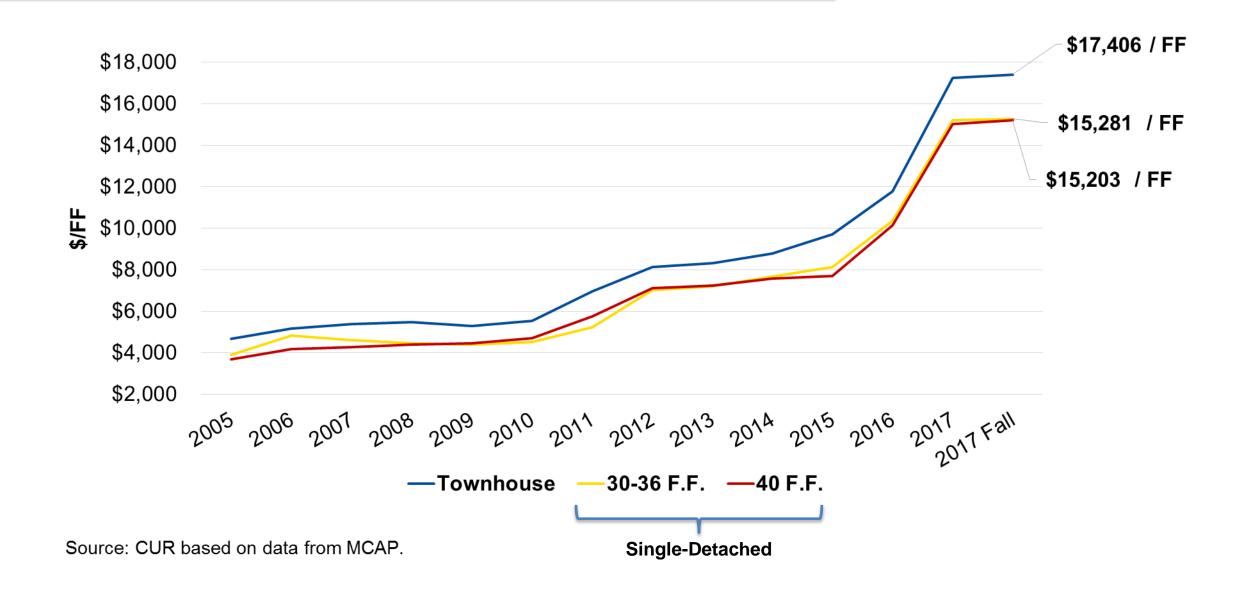
- Values based per front foot
- Covers the GTHA (13 municipalities) + Kitchener/Waterloo, Barrie/Innisfil & Guelph

High-Rise Condominium Site Value Estimates:

- Values based per buildable sq. ft.
- For 8 sub-markets in Toronto (City) + 2 in York Region

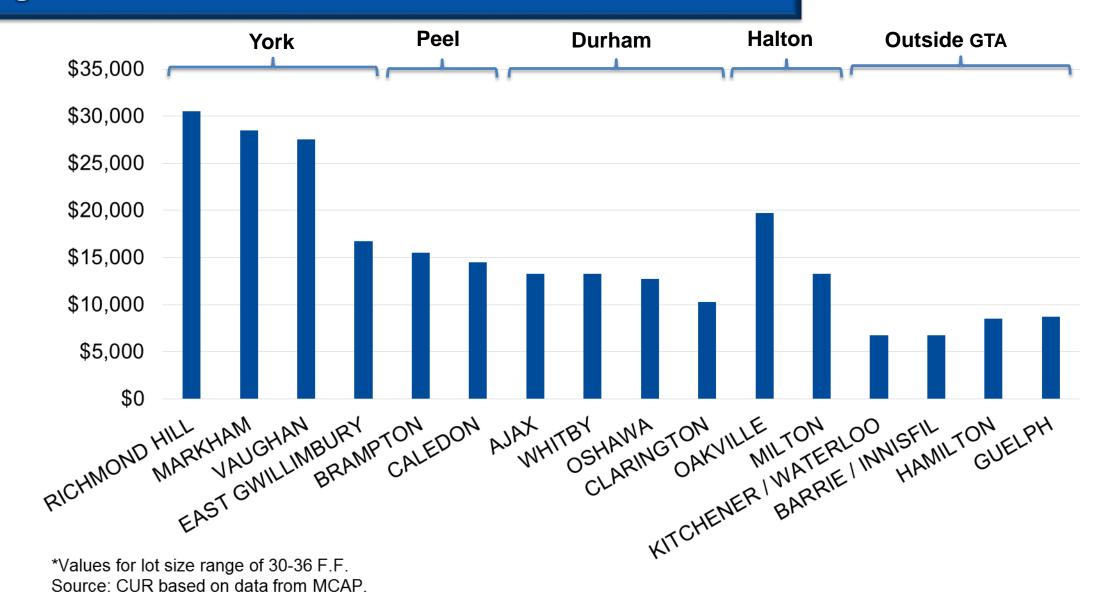
GTA Average Serviced Lot Value per Front Foot





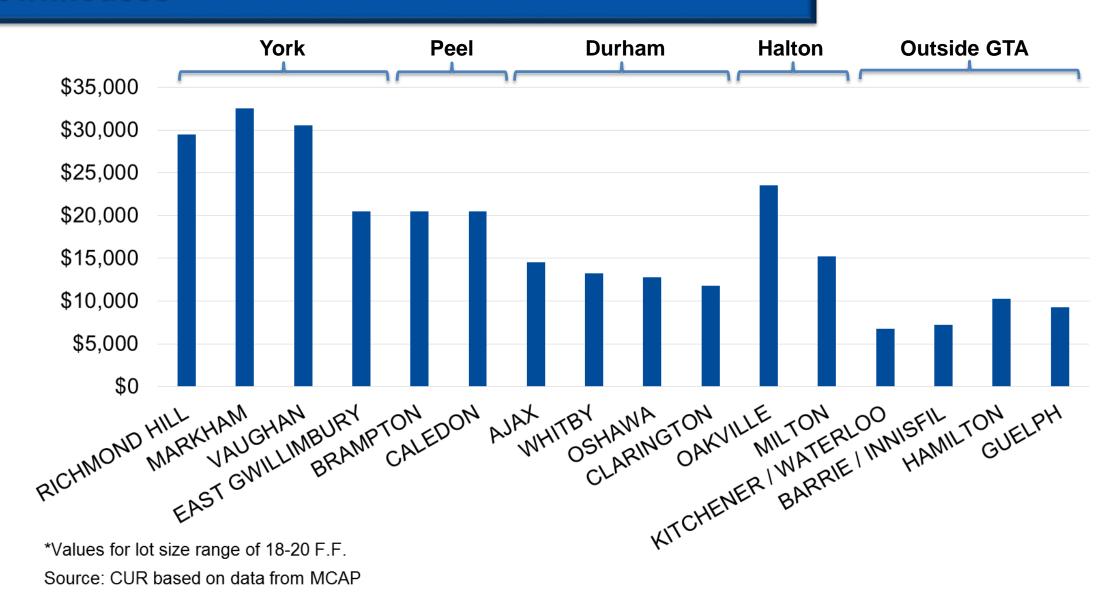
GGH Average Serviced Lot Values per Front Foot – Single-Detached Homes





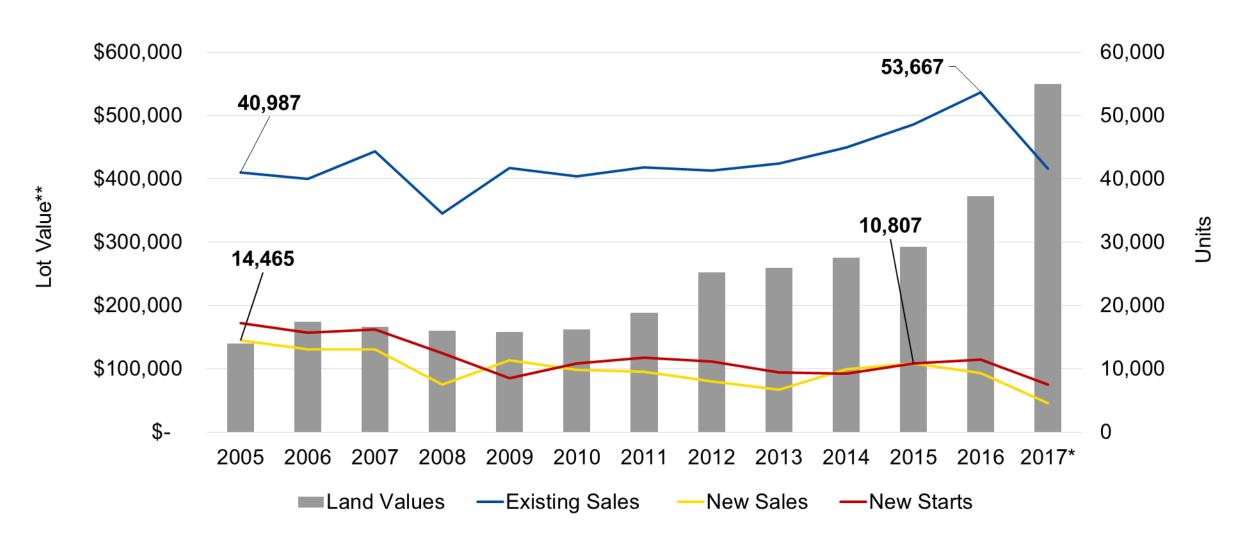
GGH Average Serviced Lot Values per Front Foot – Townhouses





Lot Values, Starts, New Sales, and MLS Sales – Single-Detached Homes

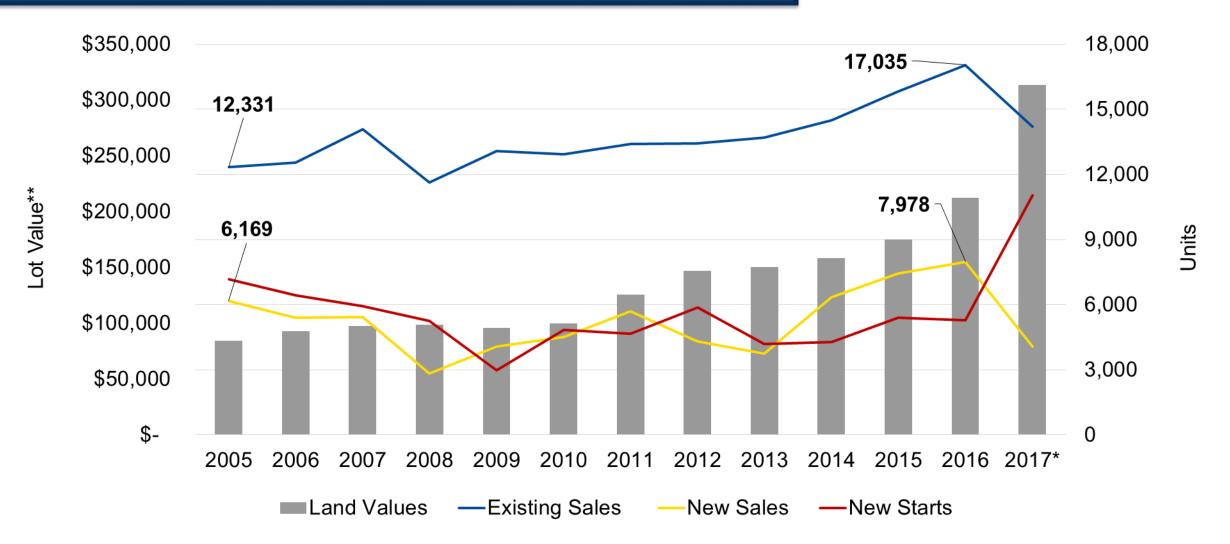




*2017 is equal to a CUR estimate **Assumed 36 F.F. lot sizes. Source: CUR based on data from MCAP, CMHC, TREB and Atlus Group.

Lot Values, Starts, New Sales, and MLS Sales – Townhouses

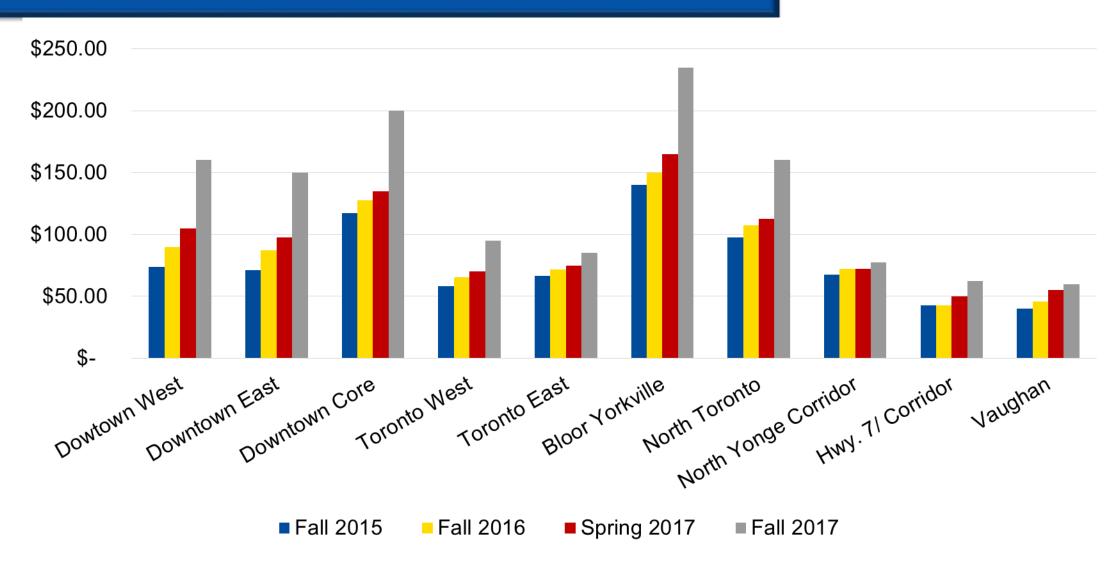




^{*2017} is equal to a CUR estimate ** Assumed 18 F.F. lot sizes. Source: CUR based on data from MCAP, CMHC, TREB, and Atlus Group.

Average Market Value per Buildable Square Foot – High-Rise Condominium





Source: CUR based on data from MCAP.



Contact

Centre for Urban Research and Land Development Faculty of Community Services Ryerson University Toronto, ON

T: 416-979-5000 ext. 3348

E: cur@ryerson.ca

www.ryerson.ca/cur @RyersonCUR